
PULBOROUGH PARISH NEIGHBOURHOOD PLAN 2014 - 2031

PRE SUBMISSION PLAN



Published by Pulborough Parish Council for public consultation under the Neighbourhood Planning (General) Regulations 2012

July 2020

CONTENTS

FOREWORD	3
INTRODUCTION & BACKGROUND	5
THE PLANNING POLICY CONTEXT	9
COMMUNITY VIEWS ON PLANNING ISSUES	14
VISION, OBJECTIVES & LAND USE POLICIES:	24
Policy 1: A Spatial Plan for the Parish Policy 2: Land at New Place Farm, Pulborough (PPNP09 & PPNP10) Policy 3: Land off Glebelands, Pulborough (PPNP11) Policy 4: Land off Station Approach, Pulborough (PPNP05) Policy 5a: Land at Harwoods Garage, Pulborough, on eastern side of A29 (PPNP06) Policy 5b: Harwoods Car Park, Pulborough, on western side of A29 (PPNP07) Policy 6: Land at Highfields (PPNP17) Policy 7: Broomers Hill Industrial Estate, Codmore Hill (PPNP24) Policy 8: Toat Café, Stane Street (PPNP27) Policy 9: Pulborough Garden Centre, Stopham Road (PPNP16) Policy 10: Multi-Purpose Community & Sports Centre, Pulborough Policy 11: West Glebe, Pulborough (PPNP01) Policy 12: Tourism Development Policy 13: Community Facilities Policy 14: Local Green Spaces Policy 15: Design	25 26 28 29 30 31 31 32 33 34 35 36 36 37 38
COMMUNITY AIMS	40
IMPLEMENTATION	42
POLICIES MAPS	43
EVIDENCE BASE DOCUMENTS	48

FOREWORD

Neighbourhood Plans were created by the Localism Act 2011 as a new way for local communities to influence the planning of the area in which they live. They can be used to:

- Develop a shared vision for a village or town.
- Choose where new homes, shops, offices and other development should be built.
- Identify and protect important local green spaces or other treasured assets.
- Influence what new buildings should look like.
- Influence what type of housing should be built.

Although Neighbourhood Plans can influence development, they cannot oppose it altogether. A Neighbourhood Plan must comply with the government's National Planning Policy Framework (in particular the presumption in favour of sustainable development) as well as the wider housing and development strategy of the relevant local authority (in this case, Horsham District Council).

In September 2013, Pulborough Parish Council agreed to create a Neighbourhood Plan for the parish (including Codmore Hill, Marehill, North Heath and Nutbourne). In 2014, work began to publicise the process and invite residents to become involved. Working groups (consisting of parish councillors and members of the public) were set up to review the existing evidence, and a Household Survey was created to ensure that the Neighbourhood Plan would be based on up to date consultation with the community.

About this (Pre Submission) Neighbourhood Plan

A Neighbourhood Plan was prepared in 2015 and was submitted for consultation both at parish level (Regulation 14) and at district authority level (Regulation 16). As a result of comments made and interviews taking place at district authority level, it was decided by the district authority that the Plan should be returned to the parish for the Neighbourhood Plan Steering Group to re-appraise the site assessment process prior to proceeding through Regulation 14 stage once again. That site assessment process has now been carried out. Both a Housing Needs Survey Report and a Site Assessment Report have been commissioned from our consultants, AECOM. As a result of those reports, some policies have been amended and are evident within this document, and the level of housing that needs to be provided has increased to 294 overall for the period to the year 2031. Some of that figure of 294 has already been accounted for in planning applications that have been approved (29) or in additional housing that has been granted to areas currently under construction (19). The remaining level of housing is the subject of policies contained within this document.

We are therefore now at Regulation 14 stage once again, and the Pre-Submission Plan is subject to a statutory 6 week period of public consultation. We encourage you to take this opportunity to read the Plan and to make any comments that you wish.

At the end of the initial 6 week period, the steering group will then review all comments made and make any appropriate changes before submitting the plan to Horsham District Council for approval. There will then be a further statutory 6 week consultation period by the District Council before submission to

an Independent Examiner. If the plan passes that independent examination, it will be put to a referendum of Pulborough parish local electorate, where a simple majority in favour will mean that it is formally accepted as a statutory planning document.

This plan will directly affect the community in which you live. Do take the time to read it and make any comments in the ways set out on page 8.

ABBREVIATIONS USED

HDC: Horsham District Council

PPNP : Pulborough Parish Neighbourhood Plan

SA: Sustainability Appraisal

SEA : Strategic Environmental Assessment

HRA : Habitats Regulations Assessment

SAC : Special Area of Conservation

SPA : Special Protection Area

NPPF : National Planning Policy Framework

HDPF : Horsham District Planning Framework

SPD : Supplementary Planning Document

EAFRD : European Union Agricultural Fund for Rural

Development

DEFRA: Department for Environment, Food and Rural Affairs

RSPB : Royal Society for the Protection of Birds

ANA : Archaeological Notification Area

HQM : Home Quality Mark

SDNP : South Downs National Park (Site Assessment Report)

MRN : Major Road Network (Site Assessment Report)

RAG : Red, Amber, Green (Site Assessment Report)

MSF : Multi Sports Facility (Local Green Spaces Study)

1. INTRODUCTION & BACKGROUND

1.1 Pulborough Parish Council is preparing a Neighbourhood Plan for the area designated by Horsham District Council (HDC) under the provisions of the Localism Act 2011 and the Neighbourhood Planning (General) Regulations 2012. The designated area is shown in Fig A below.

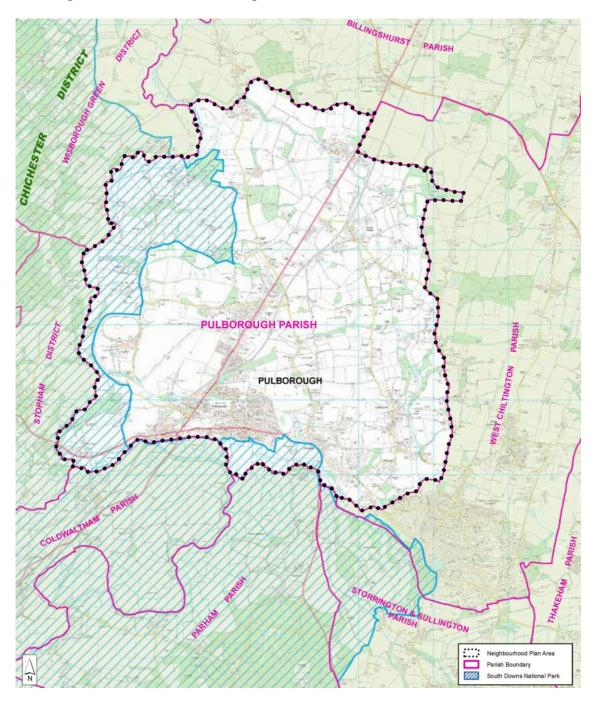


Fig A: The Designated Pulborough Parish Neighbourhood Area

1.2 The purpose of the Pulborough Parish Neighbourhood Plan (PPNP) will be to make planning policies that can be used to determine planning applications in the area. In some cases, its policies will encourage development proposals for the benefit of the local community. In others, its policies will aim to protect the special character of the parish.

- 1.3 Neighbourhood Plans provide local communities with the chance to shape the future development of their areas. Once approved at a referendum, the Plan becomes a statutory part of the development plan for the area and will carry significant weight in how planning applications are decided. Plans must therefore only contain policies that relate to land use and that can be used for this purpose. This often means that there are important issues of interest to the local community that cannot be addressed in a Plan if they are not directly related to planning.
- 1.4 Although there is considerable scope for the local community to decide on its planning policies, Plans must meet four 'basic conditions'. These are:
 - Is the Plan consistent with national planning policy?
 - Is the Plan consistent with local planning policy?
 - Does the Plan promote the principles of sustainable development?
 - Has the process of making the Plan met the requirements of European environmental standards?
- 1.5 In addition, the PPNP must be able to show that it has properly consulted local people and other relevant organisations during the process of making the Plan and has followed the Regulations.
- 1.6 These requirements will be tested by an independent examiner once the Plan is finalised. If satisfied, the examiner will recommend to HDC that the Plan goes to a referendum of the local electorate. If a simple majority of the turnout votes for the Plan then it must become adopted as formal planning policy for the area.

The Pre Submission Plan

1.7 This Pre Submission Plan provides an opportunity for the Parish Council to formally consult on the draft policies and proposals of the PPNP. The PPNP Steering Group, which has been given the responsibility by the Parish Council to oversee the preparation of the Plan, has reviewed existing national and local planning policies and how they may affect this area. It has already sought the local community's opinions on local issues that the PPNP might help address, and has engaged with planning consultants to ensure that the assessments reached are robust.

In determining policies, reference will be made to the Horsham District Local Plan Review currently being undertaken. A full or partial review of the Neighbourhood Plan will be undertaken once the Local Plan Review is in force.

1.8 The contents of this Pre Submission Plan are therefore presented to obtain the views of the local community and other organisations on the vision, objectives and policies of the Plan. The final version of the Plan will contain the proposed policies for independent examination and then a referendum of eligible voters in the designated neighbourhood area will be held.

Pulborough – the place

1.9 Pulborough Parish is located in the western part of Horsham District in the County of West Sussex and lies partially within the South Downs National Park. The River Arun forms part of the western and southern boundaries and the

crossing of the Arun overlooked by Church Hill is said to be where the main settlement originated. The A29 and A283 main roads cross within the parish and the main railway line along the Arun valley between the south coast and London has a well-used station in the parish. There are four other settlements included in the parish besides Pulborough; these are Codmore Hill, Marehill, North Heath and Nutbourne.

- 1.10 The village of Pulborough, including recent developments at Codmore Hill, north of the railway line, is one of the larger villages in West Sussex. At the 2011 Census, the parish population was 5,205 living in 2,300 households. The average population age is slightly older than the England average. The number of detached homes (40%) is higher than the England average (22%), with all other housing types therefore underrepresented. Similarly, a very high proportion (71.5%) of homes are owner-occupied.
- 1.11 The village has well over 2,000 years of local history. The great Roman road, Stane Street (now part of the A29), passed through the settlement from Chichester to London and the area was one of the most significant Roman communities in Sussex. The Domesday Book refers to a village of over sixty households and two churches, thus its local significance predates the motte-and-bailey castle on Park Mound of the Norman Conquest. Records from the thirteenth century show the manor comprising Old Place and New Place with a medieval park stretching from the village to Park Mound to the west. The village then served as a small port on the River Arun, with a bridge built at Stopham the current bridge dates from 1423. It sustained an active waterfront into the nineteenth century.
- 1.12 The railway arrived in 1859 but this did not immediately lead to any significant increase in the local population. The increase in road traffic over the last century resulted in the village being at the junction of two busy Sussex roads, which saw a new bridge for the A29 over the river (in 1936) and the demolition of properties around Swan Corner. After the war, housing development increased with council estates such as Rivermead and Rectory Close and east of London Road. Together with the development of industrial estates and two supermarkets since that time, the village has taken on more of a 'town' appearance. For more information on the historical development of the village, see the Pulborough Design Statement published in May 2013.

Sustainability Appraisal and Strategic Environmental Assessment

- 1.13 A Sustainability Appraisal (incorporating a Strategic Environmental Assessment [SA/SEA]) has been prepared to inform and assess the sustainability merits of the PPNP policies. These reports are part of the evidence base listed on page 48. The Parish Council has consulted on the scope of the assessment and this has led to the following sustainability objectives being chosen for this purpose:
 - To encourage investment in local supporting infrastructure so that homes
 of appropriate sizes, types and tenures can be provided without adversely
 affecting the existing community.
 - To ensure everyone has access to appropriate, affordable community facilities
 - To protect and enhance the quality and level of biodiversity and natural habitats within and adjoining the parish

- To conserve and enhance the quality of landscape character in the parish and the green spaces within and between its settlements.
- To conserve and enhance the quality and distinctiveness of the historical environment of the parish
- 1.14 The objectives seek to address those issues that are most relevant to the PPNP and that will shape its policy choices. The presence of important environmental designations such as the South Downs National Park, Sussex Wildlife Trust, the Arun Valley Special Protection Area, a number of other Sites of Special Scientific Interest and a wealth of heritage assets (Listed Buildings and Conservation Areas) means the PPNP will have to plan with care in order to avoid significant environmental effects. Further details on the indicators chosen for each objective are included in the separate Draft Sustainability Appraisal (SA)/Strategic Environmental Assessment (SEA) report that is published alongside the PPNP.
- 1.15 In addition, HDC has advised on the need for a Habitats Regulations Assessment (HRA) and in due course Natural England would similarly advise for the final version of the PPNP, in respect of any European designated sites within influencing distance of the parish. The HRA report forms part of the evidence base listed on page 48. The Horsham District HRA report of 2014 noted that Pulborough Parish is located within the 15 km buffer zone of the Arun Valley Special Area of Conservation/ Special Protection Area/ Ramsar site (SAC/SPA) thus:

"While any location of a Neighbourhood Plan in the District could in theory require a HRA it should be noted that the parishes of Pulborough ... are located in close proximity to the Arun Valley SAC/SPA/Ramsar site and/or water courses which flow into the site and these are likely to require especially close examination if any significant proposal was to arise through the Neighbourhood Plan or Small Sites Allocation process". (Horsham HRA, para 3.3.8, p13)

Consultation

1.16 If you have any comments to make on this Pre-Submission Plan, please do so by **midnight of 31**st **August 2020** at the latest. The simplest way to make your comments is to use the **online survey here.** However, if you prefer, you can download a pdf of the response form **here.** Responses can be submitted in the following ways:

Email: clerk@pulboroughparishcouncil.gov.uk

Write: Pulborough Parish Council, Swan View, Lower Street, Pulborough, RH20 2BF

The Pulborough Parish Council website contains all the necessary background information on the Plan. Its web address is:

Web: www.pulboroughparishcouncil.gov.uk

If you need help to comment on this Plan, due to your disability or language, we may be able to assist you or if you need this document in another format such as electronically or in large print, please contact the Parish Office on 01798 873532, or email clerk@pulboroughparishcouncil.gov.uk.

2. THE PLANNING POLICY CONTEXT

- 2.1 The Parish is part of the Horsham District in the county of West Sussex. As the local planning authority, HDC has policies and proposals that have an important significant influence over the strategy and detailed content of the PPNP.
- 2.2 The National Planning Policy Framework (NPPF) published by the Government in 2018 is also an important guide in the preparation of local plans and Neighbourhood Plans. The PPNP must demonstrate that it is consistent with the provisions of the NPPF.
- 2.3 The Horsham District Planning Framework (HDPF), currently the subject of a Local Plan Review, contains the strategic policies that were previously the subject of the 2007 Horsham District Core Strategy, and it is within that new framework that the PPNP will conform.
- 2.4 The new HDPF strategy identified a clear role for neighbourhood planning in the district in contributing to meeting local housing need. Whilst the total number of new homes needed in the district to 2031 will have to increase, their spatial distribution is not likely to change.

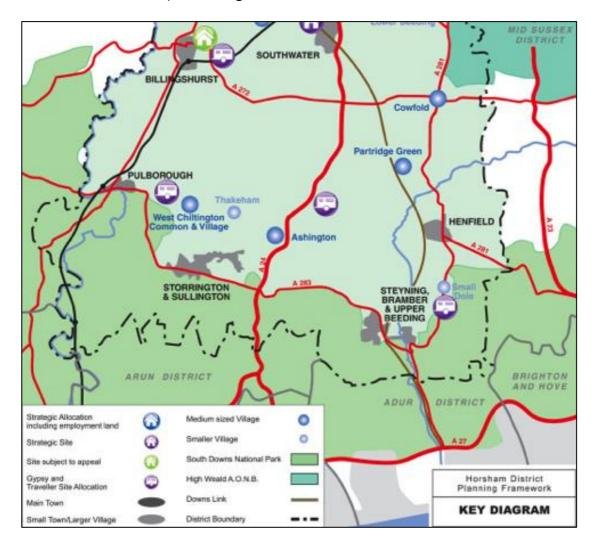
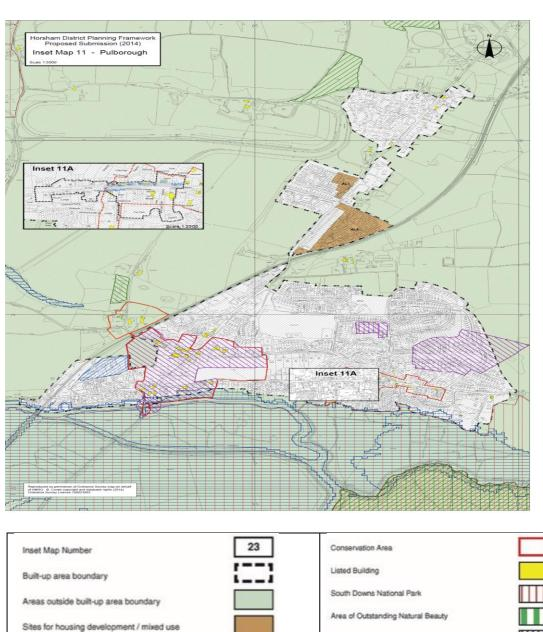


Fig B: Horsham District Planning Framework: Key Diagram

- 2.5 The HDPF "seeks to be relevant and unique and meet the objectively identified needs of Horsham District". It also sets the scene and allows for communities to "develop their own, more detailed, local Neighbourhood Plans to meet the needs of their community as they see fit and has regard to the wider area beyond the District boundary" (para 3.15).
- 2.6 It states that "villages have the potential to address identified local needs and limited development should be pursued to meet these needs and support rural services and infrastructure. However, a balance needs to be struck between environmental constraints and fundamentally altering local character ... in the future the needs of local areas can be met, hopefully building on this existing work through the new Neighbourhood Planning system" (para 3.24).
- 2.7 The HDPF contains a number of strategic and development management policies that provide an insight into the direction of future local planning policy, for the PPNP to consider. The map inset of Pulborough in Fig C (Page 11), identifies the built-up area boundaries for the Parish.
- 2.8 The HDPF policies below are some of the most relevant to the PPNP:
 - Policy 2 Strategic development
 - Policy 3 Development hierarchy
 - Policy 4 Settlement expansion
 - Policy 10 Rural economic development
 - Policy 12 Vitality and viability of existing retail centres
 - Policy 13 Town centre uses
 - Policy15 Housing provision
 - Policy 16 Meeting local housing needs
 - Policy 25 The natural environment and district character
 - Policy 26 Countryside protection
 - Policy 27 Settlement coalescence
 - Policy 31 Green infrastructure and biodiversity
 - Policy 33 Development principles
 - Policy 34 Cultural and heritage assets
 - Policy 38 Flooding
 - Policy 39 Infrastructure provision
 - Policy 40 Sustainable transport
 - Policy 43 Community facilities, leisure and recreation
- 2.9 Of these policies, three are especially important. Firstly, in Policy 3 the settlement hierarchy of the District, Pulborough, has been identified as a 'Larger Village', "with a good range of services and facilities as well as some access to public transport capable of sustaining some expansion, infilling and redevelopment". Codmore Hill is no longer specifically identified in this new hierarchy but it is considered part of the larger Pulborough village on the 2014 Proposals Map, which continues to show its built-up area boundaries.
- 2.10 In the supporting text to Policy 3 it states that the policy "seeks to ensure development takes place in a manner that ensures that the settlement pattern and the rural landscape character for the District is retained and enhanced, but still enables settlements to develop in order for them to continue to grow and thrive. The mechanism by which this will be achieved is through the designation

of built-up area boundaries and the planned expansion of existing settlements through the Local Plan or Neighbourhood Planning." (para 4.6).






Fig C: Horsham District Planning Framework Policies Map: Pulborough

- 2.11 Secondly, Policy 4 supports the expansion of built-up area boundaries in order to meet the need identified in the local area. These can be expanded through a Neighbourhood Plan where it adjoins the existing settlement boundary, is appropriate in scale and function, meets the identified local needs, does not conflict with the development strategy of the area and that the land is within an existing defensible boundary where the landscape and townscape character is preserved. This policy will help the PPNP set its site allocation assessment criteria in order to find the most suitable sites for development.
- 2.12 Thirdly, Policy 15 establishes the proposed housing provision for the District from 2011 to 2031. It requires that at least 1,500 homes are provided through Neighbourhood Plans, to be allocated in accordance with the settlement boundary. Separately a number of 750 homes are expected to come forward through 'windfall' sites. The policy does not specify how this number will be apportioned across the settlement hierarchy of Policy 3.
- 2.13 Although the settlement hierarchy is unlikely to change as the HDPF proceeds through completion and examination, the preferred housing provision strategy may change. The settlement hierarchy has not yet been completed and may change as the Local Plan Review proceeds. In the meantime the PPNP may therefore use the reasoning and evidence of the hierarchy and, to an extent, the 1,500 homes total provision number, to help determine its own housing policies. Policy 12 establishes the settlement hierarchy in its support for the district's existing retail centres. Pulborough is defined as a Secondary Centre and the other settlements in the parish have been identified as 'Tertiary centres and outlying small retail units: Smaller village centres and shops'.
- 2.14 There are also the following relevant Supplementary Planning Documents (SPD), in addition to any superseding documents:
 - 2012 Planning Obligations and Affordable Housing Supplementary Planning Document
 - 2009 Facilitating Appropriate Development
 - 2013 Pulborough Design Statement
- 2.15 The Pulborough Design Statement from 2013 was adopted by the District as a Supplementary Planning Document (SPD) under the Planning & Compulsory Purchase Act, 2004. The document is a material consideration when considering planning applications and has been produced to guide development to uphold the local character of the area in question.

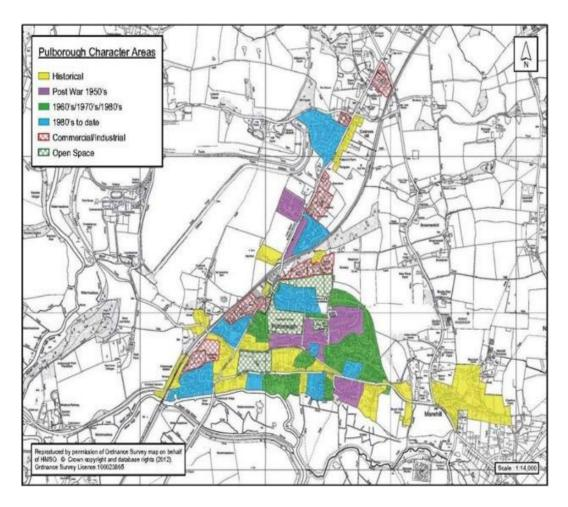


Fig D: Pulborough Design Statement 2013 - Character Areas

South Downs National Park Local Plan

- 2.16 The South Downs National Park Authority has recently submitted the first Local Plan for the whole of the South Downs National Park to the Government for examination. That Plan is now adopted, and the new South Downs Local Plan will replace the existing planning policies operating across the South Downs National park.
- 2.17 The Options consultation and evidence base of the Local Plan indicate no specific provision will be made for that part of the Park in the PPNP area.

3. COMMUNITY VIEWS ON PLANNING ISSUES

Community Engagement

- 3.1 In September 2013 Pulborough Parish Council agreed to create a Neighbourhood Plan and invited local community organisations to help form a Steering Group. The Steering Group held its first meeting on 10th December 2013.
- 3.2 From its first meetings, the Steering Group agreed that the Neighbourhood Plan could only be a success if the process was representative of the community and the final plan reflected and responded to their views.
- 3.3 To this end, the group made community engagement and consultation a leading priority and worked to ensure that everyone in the parish was aware of the Neighbourhood Plan and was given the opportunity to contribute to the process and/or submit their views. This included:
 - Public meetings on 29th March and 2nd April 2014 to explain the Neighbourhood Plan process and invite people to get involved, publicised by posters throughout the parish, in the local press and on social media.
 - Establishing a Communications & Publicity lead.
 - Exhibiting at Pulborough Parish Council's Annual Village Meetings (8th May 2014 and 11th May 2017).
 - Exhibiting at Pulborough EXPO (17th May 2014), a community event showcasing local clubs and societies.
 - Exhibiting at monthly Village Markets.
 - Exhibiting at the annual Harvest Fayre (27th September 2014)
 - Articles in the local press.
 - Articles and notices in the Parish Bulletin sent to each household.
 - Updates on the Pulborough Parish Council web site.
 - Updates on social media, including creation of a Neighbourhood Plan Facebook page and Twitter feed.
 - Creation of a Neighbourhood Plan Household Survey, sent to every household in the parish in August 2014 and accompanied by extensive publicity to maximise response rates at locations throughout the parish.
 - Publication of the survey results, to every household in the parish in June 2015.
 - Public Meeting: Refreshing the Neighbourhood Plan Strategy (22nd June 2017).

Working Groups

- 3.4 At the public meetings of 29th March and 2nd April 2014, people were invited to join one of seven thematic working groups:
 - * Our Community
 - * Our Housing
 - * Our Infrastructure
 - * Our Environment and Heritage
 - * Our Business and Economy
 - * Our Transport and Accessibility
 - * Our Health and Wellbeing

- 3.5 These groups were tasked with looking at the relevant issues and opportunities for Pulborough parish from their thematic perspective. This involved reviewing the existing evidence, including the extensive community consultation conducted in Pulborough since 2000. These include:
 - 2000 Village Appraisal
 - 2003 Community Action Plan
 - 2006 Village Design Statement for Nutbourne
 - 2007 Community Action Plan Update
 - 2010 Pulborough Transport Plan
 - 2011 Housing Needs Survey
 - 2012 Community Action Plan (2012-2015)
 - 2012 Economic Action Plan
 - 2013 Village Design Statement for Pulborough

All of the above documents can be obtained via the Pulborough Parish Council website.

3.6 This review of the existing evidence formed the basis for developing a Neighbourhood Plan Household Survey to ascertain the community's current views and provide evidence of the issues and aspirations that the Neighbourhood Plan should address and prioritise.

Community Survey

- 3.7 The Neighbourhood Plan Household Survey was conducted using a questionnaire consisting of both closed and open-ended questions (write-in answers). This approach allowed a focus on obtaining specific information whilst preserving some freedom for the respondents to contribute their own ideas and information.
- 3.8 A questionnaire in the form of a booklet was sent to every household in Pulborough (approximately 2,300 households) and additional copies were made available from the parish office and volunteers manning stations around the village during the survey period. An electronic copy of the questionnaire was made available for download from the Parish Council web site.
- 3.9 A total of 801 questionnaires were returned, a response rate of 35% of households. The overwhelming majority of responses were from older residents (40% from ages 41-64, 47.5% from those over 65) with a disappointing but not unexpected response from those under 40. The 90 responses from people under 40 were, after the first analysis, extracted and considered as a separate exercise to see if there were any marked differences in responses. No significant differences were observed. The detailed response data derived from the recent consultation is available from the Parish Council.

Community Views

3.10 As a result of the consultation work outlined above (working groups and household survey), we have identified a number of issues and aspirations that a successful Neighbourhood Plan will need to address.

- 3.11 An overwhelming majority of survey respondents (94%) agreed or strongly agreed with the proposition that "A rural feel and access to the countryside is fundamental not only to our quality of life and community identity, but also to many aspects of our economy." The following are the things people most dislike about living in Pulborough parish:
 - That the volume, speed and type of traffic (particularly large commercial traffic/HGVs) adversely affect their quality of life.
 - That recent development has brought too many houses and people without sufficient investment in infrastructure or community cohesion.
 - That the village has become too spread out and has no real commercial or social centre.
 - That there were not enough shops; either in general or naming specific types.
- 3.12 58% of survey respondents agreed or strongly agreed that "the pattern of recent housing developments and lack of connections between them is having a negative effect on the village's identity and sense of itself". 21% disagreed or strongly disagreed. The following were the top five survey responses when asked what benefits people thought development could bring to Pulborough:
 - Protection of the countryside and local assets (53%)
 - Medical and care facilities (42%)
 - A community with a balance of ages and incomes (41%)
 - Village identity and a sense of community (35%)
 - Local jobs and businesses (34%)
- 3.13 The following were the top five survey responses when asked what most concerned people about further development in Pulborough:
 - Increased traffic (69%)
 - Loss of countryside and/or green space between existing settlements (60%)
 - Oversubscribed medical and care facilities (50%)
 - Increase in crime and anti-social behaviour (45%)
 - Overloaded sewage and drainage system (37%)
- 3.14 When asked what single change would most improve their quality of life as a Pulborough resident, the top three answers given were as follows.
 - Reduced traffic and improved road safety/quality. Many people want a by-pass, both north-south and east-west.
 - More/better shops, services and facilities, including a village centre.
 - Comments on housing featured strongly; the design, position, numbers and the people who live in them.
- 3.15 The survey asked residents what additional services and amenities they would like to see in Pulborough with the following leading responses.
 - A leisure centre with gym/swimming pool etc.
 - A greater variety of shops, restaurants and a 'proper' post office.
 - Better parking, especially around the station area.
 - Better public transport

Housing Issues

- 3.16 The overwhelming majority of survey respondents favoured housing development using in-fill or brownfield development in the existing built-up area (74%) or in-fill/brownfield outside of the existing built-up area (47%). There was a marked aversion to development of greenfield sites, with only 6% of survey respondents supporting such development. Survey responses indicated support for house building through controlled extension of the existing settlement built-up areas as follows:
 - Codmore Hill (41%)
 - North Heath (30%)
 - Pulborough Village (25%)
 - Marehill (16%)
 - Nutbourne (9%)
- 3.17 Survey responses indicated the following view regarding the importance of the settlements remaining separate:
 - Codmore Hill (44% essential/important, 37% unimportant)
 - Marehill (48% essential/important, 30% unimportant)
 - North Heath (56% essential/important, 20% unimportant)
 - Nutbourne (73% essential/important, 11% unimportant)
 - Pulborough village (61% essential/important, 25% unimportant)
- 3.18 The Housing working group has recommended that the existing settlements of Nutbourne, Marehill and North Heath should remain as essentially rural settlements within the Parish.
- 3.19 Asked what type of house they would want to move to next, the top three options were Bungalow, 3-4 bed and 2-3 bed houses. The under-40 responders listed 3-4 bed, 2-3 bed and 5+ bed houses as their top three. Asked what type of housing they felt was needed in Pulborough, respondents did not select a clear preference, instead indicating a range of housing including 2-3 bed (37%), low cost (35%), Smaller retirement housing (35%) and community housing (31%). The under-40 responders listed 2-3 bed and 3-4 bed houses and eco-friendly properties. These results suggest a need for smaller homes and assisted living for downsizers, although we must bear in mind the demographic bias towards the older population in the main analysis.
- 3.20 When asked what number of new homes they thought could be built sustainably in the next 15 years, 70% indicated that they would not like to see more than 300. When asked what size of housing development would be most appropriate to Pulborough, 96% of respondents wanted housing delivered through small to medium developments. 36% also indicated support for building individual homes.
- 3.21 It has been a long-standing concern in Pulborough that recent housing developments in the village have, overall, burdened rather than benefited the community. These concerns were articulated in the Introduction to the Pulborough Community Action Plan 2012-2015 as follows:

"There is no holistic plan for Pulborough. Development is happening in a piecemeal fashion... and this is having a negative effect on the village's identity and the community's sense of itself. There is no 'heart' to the village and few links between different areas – in some ways, Pulborough does not 'make sense' in spatial terms."

"New housing developments are failing to deliver benefits to the community. Units are the wrong type (4-5 bedroom houses as opposed to smaller properties), are not affordable, and do not meet the housing needs of local people. Local jobs are not being created to match the influx of people, leading to the creation of a one-dimensional dormitory town. The perception is that new housing is hurting rather than helping."

"Infrastructure has not kept pace with development, and residents are becoming increasingly aware of and frustrated by the fact that infrastructure planning has been and remains insufficient. What infrastructure work does take place is reactive rather than proactive, and more often than not is a temporary 'sticking plaster' solution to long-term problems."

"There is an increased awareness of, and growing concern about, the speed, volume and type of traffic on Pulborough's roads. This is having an unnecessarily negative impact on economic activity and quality of life. The arrival and expansion of two major supermarkets and the several recent housing developments have significantly increased vehicle movements on the A29 and A283, yet no appropriate mitigation seems to have been considered let alone implemented. Without serious attention and action from the relevant authorities, this situation will only get worse as time goes on."

3.22 This is further reinforced by responses to the Neighbourhood Plan survey. The top three responses when asked what people most dislike about Pulborough were as follows:

- Traffic (speed, volume, type, noise and pollution)
- Overdevelopment or badly planned development (housing and major supermarkets)
- A lack of shops

3.23 The Community Working Group concluded that housing quality has a direct bearing on residents' well-being and relationships between neighbours, and recommends that all future developments should meet the code for Sustainable Homes of May 2014 Department for Communities & Local Government (DCLG) or subsequent equivalent or updated standards (i.e. the "star 3" standard specified within The Home Quality Mark by BRE) as well as to be developed in accordance with and certified by "Secured by Design".

3.24 The Housing Working Group and Environment and Heritage Working Group both recommend that the Neighbourhood Plan require that the Pulborough and Nutbourne Village Design Statements be considered in all new developments. Consideration to be given to any future larger developments contributing in practical ways to addressing existing shortfalls in essential infrastructure.

Transport & Infrastructure

3.25 The perception locally is that local roads, especially the A29 and A283, are struggling to accommodate the increase in traffic brought about in part by new housing and retail developments (as shown by responses to the Community Action Plan 2012 consultation and the Neighbourhood Plan survey). West Sussex Highways have recently conducted traffic surveys in Pulborough though they later reported that the survey failed to gain sufficient results to be of any useful meaning. If the surveys had been successful, the information, when compared with the 2009 survey for the Village Transport Plan, would have informed the Neighbourhood Plan.

3.26 62% agree or strongly agree that there is a parking problem in Pulborough, and many of those who state they disagree indicate that they believe driver behaviour is an issue. The most commonly cited areas where parking is deemed a problem are:

- Stopham Road, Station Road and Railway Station
- Lower Street area
- New Place Road and the estate roads around St Mary's school

3.27 A significant factor in the decisions reached by the Steering Group is that all the occupants of houses in Codmore Hill have to cross Pigeon Gate Bridge (road bridge over the railway line) to reach the main village infrastructure such as, for example, the school, the primary care centre, the library, the village hall, all the churches and the recreational facilities. This relatively narrow bridge places pedestrians in danger due to its proximity to and fumes from heavy traffic using the A29. Plans have been discussed for a separate footbridge close to the road bridge and Section 106 agreements have already allocated funds for that purpose. Network Rail confirmed in 2015 that they would not unreasonably object to a separate foot bridge being constructed. In addition, there is currently a footpath, Path No. 2330, that runs from the A29 near Sainsbury, crosses the railway track at track level and then climbs a fairly steep hill to New Place Nurseries. It then passes adjacent to the school grounds and onwards into Lower Street. Development of this path is needed as well as the pedestrian footbridge above prior to any further housing development being considered suitable north of the roundabout on Codmore Hill.

3.28 The Transport and Infrastructure working group recommend that infrastructure planning conditions on new developments should be rigorously enforced and that the Neighbourhood Plan should include policies to require this. The Transport and Infrastructure working group report that Pulborough's network of sewerage and drainage pipes is generally old and in need of upgrade, with significant amounts of surface and ground water entering the sewerage system without adequate monitoring/reporting to allow the planning authorities to accurately assess the impact of further development. It is reported that this has led to flooding incidents in three separate locations in the parish. Estimates of demand on water, sewerage and drainage and its impact on current provision should be examined before any new development and the Neighbourhood Plan should include policies to require this.

3.29 Pulborough's flood plain (including Pulborough Brooks) performs a vital function and the Neighbourhood Plan should include policies that preserve this.

Survey results show that 95% of respondents agree or strongly agree with the proposition that Pulborough's railway station is an important asset and the Neighbourhood Plan should include policies that protect it. 93% of respondents are in favour of development at the railway station as long as it brings improvement to parking and better access to the railway and related services.

3.30 The Community Action Plan 2012 identified disabled access to and egress from the up-line at Pulborough station as an issue. Any redevelopment of the station should include a resolution to this. Planning application DC/16/0728 approved on 12th November 2018 has addressed this issue and the Steering Group looks forward to its completion.

Community Facilities

- 3.31 Concerns raised in the Community Action Plan 2012-2015 regarding the impact of recent and future development on community cohesion are echoed in responses to the Neighbourhood Plan Survey. The key issues are thought to be:
 - The lack of a village centre undermines the community's sense of itself and (despite the existence of a village hall and a sports and social club) means there is no obvious shared social/community focal point.
 - The increasingly spread out shape of the village undermines the sense of a single village community and makes it difficult for people to get from one part of the village to another on foot. Residents north of the railway line are particularly cut off in this way.
 - The rise in population without much thought or investment in bringing the community together or providing amenities not only undermines community cohesion but also undercuts civic pride and the sense of shared ownership, fuelling antisocial behaviour and the fear of crime.
 - It should also be considered that development can address other problems of community cohesion such as local people not being able to afford local housing or an ageing demographic.
- 3.32 There are plans in place (or being drawn up) for the replacement or renovation of the following community assets:
 - Library Pulborough Community Partnership has worked with WSCC to safeguard the library and has provided an additional social centre by introducing a weekly community hub into the library.
 - Sports & Social Club Pulborough Parish Council are planning to renovate/rebuild this asset.
 - Youth Club the current premises ('The Shack') are unlikely to be available
 after the end of 2020 which is when the current lease expires. Pulborough
 Parish Council would support any plans to construct a new youth club
 within or adjacent to the proposed development in and around new
 Place Farm.

The Neighbourhood Plan must take account of these initiatives and seek to ensure further development complements them.

3.33 79% of survey respondents agreed that the Neighbourhood Plan should seek to locate new childcare facilities in the Parish should any additional housing require it. In addition, prior to the introduction of any new housing development

the impact on educational provision should be determined and plans put in place to meet that demand.

- 3.34 The Community Action Plan 2012-2015 highlighted concerns that an additional/improved drop-off point and an emergency bay are needed at the Primary Care Centre. Both survey responses and interactions with the public during consultation indicate deep concern that increased housing will overstretch the current medical and care services in Pulborough. Many that report such concerns say they feel this is already happening. Indications from the Primary Care Centre are that capacity would be reached should the number of patients increase by another 3,000. In that event a further facility or an increase in the present infrastructure would become a priority.
- 3.35 Pulborough's social activities appear to target either the young or the retired and are mainly run by volunteers. Many of these activities take place at Pulborough Village Hall, which has four meeting halls that are hired out to local groups and clubs. The Youth Club has often struggled in terms of trained youth workers, volunteers and facilities and the Neighbourhood Plan should seek to provide support where relevant.
- 3.36 The recreation ground is a multi-sports facility. Cricket nets and goal posts are provided. At the weekends it is used by local football and cricket clubs. Hard courts are available for tennis, netball and stoolball. The Parish Council has provided a youth shelter adjacent to the playground which is used by teenagers as a place to hang out, and the children's play area has excellent equipment and is well used throughout the year. It also serves as a local meeting point for young parents. In 2016, outside gym equipment was installed on the recreation ground, which has provided a further fitness opportunity and is being well used by all ages. The 2007 Community Plan Update found that improving sports facilities was a priority for local people.
- 3.37 Pulborough Sports & Social Club is a facility which needs renovation and is not really fit for purpose considering recent increases in the village population. The Parish Council is currently in negotiation with architects, designers and Horsham District Council in progressing a partial rebuild and refurbishment on the existing footprint.
- 3.38 After much consultation within the Parish Council and also with the parish as a whole, it was agreed that the village should adopt Neighbourhood Wardens. These were introduced in 2016 and have proved to be very effective, not only in detecting and dealing with antisocial behaviour but also in providing help and guidance to those both young and old as well as the vulnerable within the village.

Economic Development & Tourism

3.39 The "Pulborough Economic Vision and Action Plan" produced in 2012 by Simpson Consulting for West Sussex County Council and Pulborough Community Partnership highlights some important factors that the Neighbourhood Plan should address:

"Economic strengths include skills levels, communications, a diverse range of sectors, strong land based industries, relatively low levels of unemployment and a business representation organisation already operational (but which has subsequently closed)."

"Economic weaknesses include low numbers of businesses compared to many other comparable Market Towns in West Sussex, high numbers of very small businesses, outward migration so skills are not being deployed locally, and weak representation in knowledge economy businesses (the lack of an effective business representation organisation is also a major issue). Overall there is no strong market pull for a business to be located in Pulborough." "The growing population of Pulborough needs more employment based locally:

- To offer a greater range of work opportunities closer to home and to reduce travel away from the village
- To generate more turnover in the village economy by locally based workers using their spending power on goods and services based in the village.
- To increase the range of goods and services available locally"

3.40 When asked what approach the Neighbourhood Plan should take to the issue of there being no village centre (retail hub), 50% of respondents thought we should choose one area (Lower Street being the clear favourite with 58%), whilst 36% thought we should support all four commercially active areas. There is a clear desire for Lower Street to be actively supported as a retail hub, but not to totally exclude other areas. The Neighbourhood Plan should therefore contain a clear strategy for how these different areas can operate successfully together. The survey indicates support for allocating land for a wide range of different business use:

- Shops / retail (58%)
- Light industrial (47%)
- Food (43%)
- Starter units (39%)
- Tourism (38%)
- Office (26%)
- Factories (15%)
- 3.41 Of survey respondents, 82% were in favour of the Neighbourhood Plan allocating land for a business centre providing low-cost, flexible workspaces and services for local start-ups, small businesses, freelancers and home workers. 88% of survey respondents were in favour of the Neighbourhood Plan developing policies that complement a visitor economy strategy marketing Pulborough as a conveniently located gateway to rural West Sussex.
- 3.42 The Business & Economy working group recommends that opportunities to extend existing business parks for new businesses should be encouraged and that improvements in broadband and mobile networks are essential to support the growth of local businesses. It also recommends that the public realm of Lower Street needs improving to create a safer and more attractive location for retail activity and that any re-development of the station area should take the opportunity to create new small commercial units for offices and mixed use to allow current local home based business to expand and stay within the area. Opportunities to provide a business hub would be supported, with suitable provision for parking.

3.43 Pulborough is approximately in the centre of the northern boundary of the South Downs National Park and has a railway station that could provide a major point of access to that park. Tourist information, signage, and bus routes from the station are not good and need to be improved. Help for would-be visitors/tourists is nearly non-existent. Pulborough has a large cache of listed buildings which are unfortunately spread over a wide area. The only exception is the area around the Church and old Rectory Lane. Walking to the village from the railway station is unpleasant due to high volumes of traffic, exhaust fumes, narrow footpaths and the need to negotiate two mini roundabouts. In the 2007 Community Plan Update, making Pulborough more attractive to visitors was listed as an important local priority. The Chequers Hotel on Old Rectory Lane is the only hotel within the village. Only two other properties offer bed and breakfast accommodation.

Environment & Heritage

3.44 Pulborough residents value and appreciate the beauty of their surrounding landscape with its access via public pathways. The landscaped downs around Pulborough are as much part of Pulborough's heritage as the listed buildings and should be protected. This view is supported by the survey, where 53% of respondents said that protection of the countryside was the most important benefit that sustainable development could bring to Pulborough. Similarly, when asked what most concerned them about further development, 60% responded that the loss of countryside and/or green space between existing settlements was their greatest worry. The West and East Glebe fields together with the recreation fields are not only valuable amenities but should be considered as the "green lungs" of the village.

3.45 In 2018, following a concept put forward by the Pulborough Community Partnership, Horsham District Council was awarded £200,000 from the European Union's Agricultural Fund for Rural Development Programme (EAFRD) to support rural tourism, and has to developed a WildArt Trail in Pulborough. The funding comes via the Rural Payments Agency, the finance arm of the Department for Rural Affairs (Defra). The funds have been used to create a 4 kilometre nature/art based walk, starting from Pulborough railway station, going through the village, across Pulborough Brooks and then on to the Royal Society for the Protection of Birds (RSPB) nature reserve, and vice versa. This is a great opportunity to boost tourism and the retail economy within Pulborough and supports Pulborough's claim to be the gateway to the South Downs National Park.

4. VISION, OBJECTIVES & LAND USE POLICIES

Vision

4.1 "The vision for Pulborough Parish is to be a balanced living and working community at the heart of rural West Sussex that maximises its location, links and assets to deliver the highest possible quality of life to all its residents whilst supporting a varied, thriving local economy and maintaining the village's role as an important service centre."

Objectives

Environment

- To conserve the landscape, scenic beauty and views of the South Downs National Park and other surrounding countryside
- To conserve the rural character and qualities of the other landscapes of the parish and of the identity of the village
- To avoid any significant impacts on the Arun Valley Special Area of Conservation or on any other biodiversity assets in the parish
- To sustain and enhance the character of Listed Buildings and the Conservation Areas

Community

- To protect and provide additional community facilities to support all age groups and a wider range of parish needs
- To improve the connectivity within the village so that people can get about safely and pleasantly on foot or by bike/mobility scooter, or by public transport
- To create the feeling of a unified community
- To increase the capacity of local primary and secondary school places
- To better manage the effects of car parking and traffic in the village
- To improve the feeling of safety and wellbeing in the community and to reduce the fear of crime
- To retain as far as possible the public houses that remain within the parish
- To resist any proposals that will result in the loss of any community facility as
 designated under Policy 13 unless that loss can be fully justified in the
 respect that the community benefit is no longer relevant or necessary
- To resist any development of any community facility unless that facility is provided in a satisfactory location in advance of any loss

New Homes

- To reuse brownfield sites and where possible to renovate disused agricultural buildings.
- To meet the needs of local people by building types of homes that have not been a major part of schemes of the last few years - smaller homes for starter homes for younger people and families and downsizing homes for older residents.
- To enable older households to downsize to free up mid-size homes occupied by older couples or individuals.
- To focus small developments in the village, with any larger, high value detached homes (where owners are likely to operate one or more cars) being more suitable to the more rural areas.

Employment

- To encourage economic development at existing economic areas
- To encourage retail development along Lower Street as the community's preferred retail heart whilst also supporting the other established commercial areas
- To encourage a diversity of business and the creation of a stronger visitor economy
- To support home-based business to move to first premises through provision of a local business centre in the village
- To protect the agriculture and horticultural land from unnecessary loss

Land Use Policies

- 4.2 Land use policies are used to determine planning applications made for development proposals. They can establish the principles for retaining or changing the use of land in settlements and in the countryside. They can also set out the conditions against which development proposals will be judged in terms of their design, access etc.
- 4.3 The purpose of these policies is to either encourage planning applications to be made for things the local community wants to see happen or to discourage applications for developments that they do not want to happen. Policies must be clearly written so they can be easily applied when considering planning applications.
- 4.4 The Plan deliberately avoids repeating existing national or local planning policies. The proposed policies therefore focus on a relatively small number of key development issues in the area. For all other planning matters, the national and local policies or other planning documents the National Planning Policy Framework and the HDC Local Plan will continue to be used.
- 4.5 Set out below are the proposed policies of the Plan. Each policy has a number, title and reference to the Pulborough Parish Neighbourhood Plan (PPNP) numbers. The policy itself is written in bold italics for ease of reference. There is also a short statement explaining the intention of the policy and any other relevant background information. At the end of this document is the Policies Map where a policy refers to a specific site or area then it is shown on the Map.

Policy 1: A Spatial Plan for the Parish

The Neighbourhood Plan defines the Built-up Area Boundary of Pulborough, as shown on the Policies Map. Development proposals located inside this boundary will be supported provided they accord with the other provisions of the development plan. Development proposals outside of this boundary will be required to conform to development plan policies in respect of the control of development in the countryside.

4.6 This policy restates the established development plan principle of defining a built-up area boundary around the village of Pulborough (including Codmore Hill) to direct housing and other development within the boundary. Only development necessary and especially suited to the countryside will be appropriate beyond the boundary. The hamlets of the parish – Marehill, North

Heath and Nutbourne – are not appropriate for any intensification of their existing built areas as they are remote from any local services. Future development at Brinsbury College is already managed in planning policy terms by adopted supplementary planning guidance.

- 4.7 The boundary defined on the Policies Map has amended that shown on the proposed HDPF Proposals Map to allow for the allocation of land in policies 2, 3 and 6 of the PPNP. Otherwise, the boundary remains consistent with the HDPF.
- 4.8 The boundary change resulted from an assessment of the preferred spatial plan for the Pulborough village area, given that land has been made available for development on the northern edge of the main village and at Codmore Hill. With the scale of recent housing and other developments in both areas, it was not considered reasonable for the spatial plan to seek to accommodate development in both locations, as this may total over 650 new homes. This scale of development would not be supported by the local community with considerable concerns about the primary school and utilities capacity to support more housing in the plan period. Furthermore, The Planning Inspector's conclusion for the Oddstones site Appeal (DC/09/0488) acknowledged that "The Appeal site is outside of the built-up area and therefore in conflict with Policy DC1" and only allowed the Appeal on housing supply grounds. Finally, the close proximity of the village to the Arun Valley Special Protection Area is also a greater constraint on housing development here than in many other rural areas of the district.
- 4.9 The choice of spatial plan has been informed by the initial sustainability appraisal of the two options and by the residents' survey summarised in Section 3 of the PPNP. At the outset, it was considered that the choices must comprise land immediately adjoining Pulborough built up area boundary but also outside the South Downs National Park and its immediate setting. Further, the land could not be in an area of known flood risk. The potential impact on the Arun Valley Special Protection Area was not a deciding factor as the spatial options are both in similar proximity to the Area. Finally, significant weight has been given to enabling the reuse of brownfield land.
- 4.10 The conclusion is a preferred spatial plan that allows for a small infill development at Highfield located below the development that is currently taking place opposite Sopers Cottages, and for a major new housing development at New Place Farm, off Glebelands. Most of the land at New Place Farm is brownfield and is in close proximity to the major local services, especially the primary school, medical centre and a major supermarket. The potential of future growth at Codmore Hill, though discounted in this PPNP, will be assessed in a review alongside other spatial options.

<u>Policy 2: Land at New Place Farm, Pulborough</u> – New Place Nurseries and Land adjacent to Drovers Lane (PPNP09 & PPNP10)

The Pulborough Neighbourhood Plan supports the development of the site known as Land at New Place Farm, Pulborough (5.8 Ha) as shown on the Policies Map for approximately 170 dwellings. Any proposal must be delivered in accordance with the following principles:

i. Any proposal must include a landscape-led masterplan for which there should be consideration of the following criteria:

- a) A thorough understanding of the wider landscape impact of any proposal is demonstrated as well as considering all the elements which contribute to the character of the site. Regard should be given to visibility and key views. These should inform design and layout of the site;
- b) Where appropriate existing field boundaries will be retained and enhanced with native species to ensure an appropriate and effective soft scape/green transition from urban to rural and help to minimise the visual impact of the proposal.
- ii. Any proposal will deliver predominantly 2 and 3 bed dwellings to meet local need. The layout and location of this housing will be outlined in the masterplan and should be of an appropriate scale and massing in keeping with the character of the surroundings. Regard should be given to the Pulborough Design Statement;
- iii. Any proposal will deliver affordable homes in accordance with identified need and the policies in the development plan;
- iv. Primary access into the site will be delivered off Glebelands;
- v. A comprehensive transport assessment must be submitted with the application. Any reasonable mitigation to make the development proposal acceptable in planning terms must be implemented in full;
- vi. A full ecological and biodiversity survey of the site is submitted as part of the application. Any reasonable mitigation proposed by the surveys must be implemented in full:
- vii. A contamination assessment of the site is submitted as part of the application. Any reasonable mitigation proposed by the assessment must be implemented in full;
- viii. Support is given to the provision of Sustainable Drainage (SuDs) and green infrastructure with the opportunity to create and enhance local habitats and bring about a net increase biodiversity;
- ix. Appropriate contributions to local community facilities is made to make the proposal acceptable in planning terms;
- x. All external lighting shall be designed and laid out to minimise light pollution and support the dark skies policy of the South Downs National Park:
- xi. A countryside park is provided on the northern half of the site in accordance with the Policy Map;
- xii. Part of the intended site covers the Large Roman Settlement Archaeological Notification Area. Assessing any potential deposits should be part of any archaeological survey;
- xiii. Any development should be sympathetic to existing listed buildings adjacent to the site;
- xiv. Schemes proposed for a site shall identify and retain those features on site that are particularly important for bats and any impacts likely to cause disturbance to important routes used by bats for foraging or commuting; and show how and where any external lighting will be installed (through the provision of appropriate lighting contour plans, Isolux drawings and technical specifications) so that it can be clearly demonstrated that areas to be lit will not disturb or prevent bats using their territory;
- xv. All external lighting shall be installed in accordance with the specifications and locations set out in the scheme and maintained thereafter in accordance with the scheme. Under no circumstances should any other external lighting be installed without prior consent from the local planning authority.

- 4.11 This policy allocates New Place Farm Nursery located on the northern edge of Pulborough village and the land immediately to the south of the nursery, for a housing scheme that may comprise 174 homes. The land is available for development and the landowner has indicated an approval in principle to the provisions of this policy.
- 4.12 The development principles in the policy are intended to deliver a successful housing scheme that not only blends well with the existing housing, landscape and local roads but also makes a proper contribution to improving local community infrastructure. Crucially, this scale of housing development (and that of Policy 3) can just about be accommodated in the capacity of the nearby primary school. In addition, its close proximity to the Recreation Ground means it is more beneficial for the scheme to contribute to its facilities rather than to create another public open space.

Policy 3: Land off Glebelands, Pulborough (PPNP11)

The Pulborough Neighbourhood Plan supports the development of the site known as Land at Glebelands, Pulborough (0.8 Ha) as shown on the Policies Map for approximately 20 dwellings. Any proposal must be delivered in accordance with the following principles:

- The site will come forward as a Community Land Trust proposal and will deliver affordable housing, and may provide opportunities for selfbuild;
- ii. Affordable housing provision will be made available to qualifying households with a local connection and should be in conformity with the district's housing policy;
- iii. Primary access will be delivered off Glebelands;
- iv. A comprehensive transport assessment would be required at the planning application stage;
- v. All external lighting shall be designed and laid out to minimise light pollution and support the dark skies policy of the South Downs National Park:
- vi. Where appropriate existing field boundaries will be retained and enhanced with native species to ensure an appropriate and effective soft scape/green transition/buffers from urban to rural and help to minimise the visual impact of the proposal;
- vii. Regard should be given to visibility and key views. These should inform design and layout of the site;
- viii. Part of the intended site covers the Large Roman Settlement Archaeological Notification Area. Assessing any potential deposits should be part of any archaeological survey;
- ix. Schemes proposed for a site shall identify and retain those features on site that are particularly important for bats and any impacts likely to cause disturbance to important routes used by bats for foraging or commuting; and show how and where any external lighting will be installed (through the provision of appropriate lighting contour plans, Isolux drawings and technical specifications) so that it can be clearly demonstrated that areas to be lit will not disturb or prevent bats using their territory;

- x. All external lighting shall be installed in accordance with the specifications and locations set out in the scheme and maintained thereafter in accordance with the scheme. Under no circumstances should any other external lighting be installed without prior consent from the local planning authority.
- 4.13 This policy allocates land immediately to the south of New Place Farm for a housing development scheme that may comprise 20 dwellings intended as affordable homes for local people in perpetuity and as self-build homes. The land has been made available for this purpose by the landowner.
- 4.14 The land creates the opportunity to establish a Community Land Trust scheme to deliver a mix of self-build and affordable homes (to be retained in perpetuity for local people). A Trust has recently been formed and is expected to bring forward a scheme as a normal planning application for this land in due course.

Policy 4: Land off Station Approach, Pulborough (PPNP05)

The Pulborough Neighbourhood Plan supports the development of the site known as Land off Station Approach, Pulborough (0.3 Ha) as shown on the Policies Map for approximately 18 dwellings. Any proposal must be delivered in accordance with the following principles:

- i. The proposal should come forward as a mixed-use development comprising of retail and office uses (A1, A2 and B1) primarily on the ground floor with residential development on the upper floors;
- ii. The proposal should come forward with no net loss of employment floorspace unless it can be demonstrated further employment is not viable on this site, supported by robust evidence and an appropriate marketing campaign;
- iii. Any proposal should be sympathetic to local character. Particular regard should be given to design, height, massing and use of materials appropriate to the local context;
- iv. Appropriate parking provision is provided to support the development;
- v. Schemes proposed for a site shall identify and retain those features on site that are particularly important for bats and any impacts likely to cause disturbance to important routes used by bats for foraging or commuting; and show how and where any external lighting will be installed (through the provision of appropriate lighting contour plans, Isolux drawings and technical specifications) so that it can be clearly demonstrated that areas to be lit will not disturb or prevent bats using their territory;
- vi. All external lighting shall be installed in accordance with the specifications and locations set out in the scheme and maintained thereafter in accordance with the scheme. Under no circumstances should any other external lighting be installed without prior consent from the local planning authority;
- vii. The site was a garage and vehicle sales facility in the past, therefore a ground contamination report should be carried out before any new development.

- 4.15 A large part of the site is currently held under a lease which does not expire until 2021, and that may well be extended for a further six years.
- 4.16 Change of use from commercial to mixed use will relate better to the surrounding residential properties.

<u>Policy 5a: Land at Harwoods Garage, Pulborough, on eastern side of A29</u> (PPNP06)

The Pulborough Neighbourhood Plan supports the development of the site known as Land at former Harwood Garage, Pulborough as shown on the Policies Map for approximately 15 dwellings. Any proposal must be delivered in accordance with the following principles:

- i. The proposal should come forward as a mixed-use development and support is given to the following uses of retail, commercial or community and residential development; If employment generating uses are no longer viable on the site it must be robustly demonstrated through an agreed comprehensive viability and marketing strategy or it can be demonstrated commercial uses on this site are relocated elsewhere in the district with no net loss of commercial floorspace;
- ii. Any proposal should be sympathetic to local character. Particular regard should be given to design, height, massing and use of materials appropriate to the local context;
- iii. A comprehensive environmental assessment must be submitted with the application. Any reasonable mitigation to make the development proposal acceptable in planning terms must be implemented in full;
- iv. Safe access and safe parking is provided on site;
- v. Any proposal should safeguard protection for Tree Preservation Orders and appropriate mitigation is applied;
- vi. Schemes proposed for a site shall identify and retain those features on site that are particularly important for bats and any impacts likely to cause disturbance to important routes used by bats for foraging or commuting; and show how and where any external lighting will be installed (through the provision of appropriate lighting contour plans, Isolux drawings and technical specifications) so that it can be clearly demonstrated that areas to be lit will not disturb or prevent bats using their territory;
- vii. All external lighting shall be installed in accordance with the specifications and locations set out in the scheme and maintained thereafter in accordance with the scheme. Under no circumstances should any other external lighting be installed without prior consent from the local planning authority;
- viii. The site has been a garage and vehicle sales facility for many years, therefore a ground contamination report should be carried out before any new development.
- 4.17 The Household Survey indicated a strong desire for additional childcare facilities and support would be given to proposals to provide such facilities within the development.

4.18 Recent housing developments local to this site have highlighted the need to provide public/community services and support would be given to commercial enterprises of this nature within the site.

Policy 5b: Harwoods Car Park, Pulborough, on western side of A29 (PPNP07)

The Pulborough Neighbourhood Plan supports the development of the site known as Harwoods Car Park as shown on the Policies Map for approximately 9 dwellings. Any proposal must be delivered in accordance with the following principles:

- Any proposal should be sympathetic to local character. Particular regard should be given to design, height and massing and the use of materials appropriate to the local context;
- ii. Any proposal should safeguard protection for Tree Preservation areas and appropriate mitigation applied;
- iii. Safe access and safe parking are provided on site;
- iv. Schemes proposed for a site shall identify and retain those features on site that are particularly important for bats and any impacts likely to cause disturbance to important routes used by bats for foraging or commuting; and show how and where any external lighting will be installed (through the provision of appropriate lighting contour plans, Isolux drawings and technical specifications) so that it can be clearly demonstrated that areas to be lit will not disturb or prevent bats using their territory;
- v. All external lighting shall be installed in accordance with the specifications and locations set out in the scheme and maintained thereafter in accordance with the scheme. Under no circumstances should any other external lighting be installed without prior consent from the local planning authority.

Policy 6: Land at Highfields (PPNP17)

The Pulborough Neighbourhood Plan supports the site known as Land at Highfields, Pulborough (0.98 Ha) as shown on the Policies Map for approximately 26 houses. Any proposal must be delivered in accordance with the following principles:

- i. A traffic management scheme is submitted which will indicate that access on to the site is via the new development at Brookfields; not directly on to the A29:
- ii. The site is within an Archaeological Notification Area (ANA). An archaeological assessment would be required and the appropriate mitigation carried out;
- iii. Any proposal will deliver affordable housing in accordance with identified need and the policies within the Neighbourhood Plan;
- iv. Schemes proposed for a site shall identify and retain those features on site that are particularly important for bats and any impacts likely to cause disturbance to important routes used by bats for foraging or commuting; and show how and where any external lighting will be installed (through the provision of appropriate lighting contour plans, Isolux drawings and technical specifications) so that it can be clearly

- demonstrated that areas to be lit will not disturb or prevent bats using their territory;
- v. All external lighting shall be installed in accordance with the specifications and locations set out in the scheme and maintained thereafter in accordance with the scheme. Under no circumstances should any other external lighting be installed without prior consent from the local planning authority.
- 4.19 This policy allocates land immediately to the south of the current housing development known as Brookfields. This land is available, developable and deliverable.
- 4.20 The development affords a natural infill on the western side of Sopers Hill and is in close proximity to much of the existing recreational and community facilities.

Policy 7: Broomers Hill Industrial Estate, Codmore Hill (PPNP24)

Pulborough Neighbourhood Plan allocates commercial uses at Land South of Broomers Hill Industrial Estate as shown on the Policies Map (3 Ha) for commercial uses only. Support is given to any proposal subject to the following criteria being met:

- Support is given to the development of commercial uses at Land South of Broomers Hill. Particular support is given to providing premises for start-up and expanding commercial uses;
- ii. Safe access is achieved off the A29:
- iii. Appropriate provision for non-vehicular modes of transport is made to improve connectivity from the site back into the village of Pulborough. Support would be given to the creation of a footpath/cycle way to link Broomers Hill at a point adjacent to the industrial site, following the western side of the railway line down to meet the existing footpath at Riverside (Path No. 2330);
- vi. Where appropriate existing field boundaries will be retained and enhanced with native species to ensure an appropriate and effective soft scape/green transition from proposed development to the wider open countryside and help to minimise the visual impact of the proposal;
- vii. A full ecological and biodiversity survey of the site is submitted as part of any application. Any recommendations arising from the assessment or study in order to make the development acceptable in planning terms must be implemented;
- viii. Any proposal should look to meet and implement the highest energy efficiency standards for commercial buildings;
- ix. Any proposal should demonstrate it is appropriate to the local context. Particular regard should be given to design, height, massing and use of materials appropriate to the local context;
- x. All external lighting shall be designed and laid out to minimise light pollution and support the dark skies policy of the South Downs National Park:
- xi. Any development should be sympathetic to existing listed buildings adjacent to the site;
- xii. Schemes proposed for a site shall identify and retain those features on site that are particularly important for bats and any impacts likely to

cause disturbance to important routes used by bats for foraging or commuting; and show how and where any external lighting will be installed (through the provision of appropriate lighting contour plans, Isolux drawings and technical specifications) so that it can be clearly demonstrated that areas to be lit will not disturb or prevent bats using their territory;

- xiii. All external lighting shall be installed in accordance with the specifications and locations set out in the scheme and maintained thereafter in accordance with the scheme. Under no circumstances should any other external lighting be installed without prior consent from the local planning authority.
- 4.21 This policy allocates land to encourage new employment development at the most appropriate location in the parish. The site adjoins an existing business area on the edge of Codmore Hill and can be accessed from the A29. The built-up area boundary at Codmore Hill has been redefined in Policy 1 to make provision for this allocation which closes the gap between the existing built-up area and the Broomers Hill Industrial Estate. However, that change has been made only for the purpose of this allocation. Should a business scheme not be implemented then the land will be safeguarded from any other form of development pending a future review of the PPNP or another development plan document.
- 4.22 Research shows that a large number of home-based businesses locally do not expand into commercial premises or take on employees because of the cost/risk. The policy is especially encouraging of the provision of business units for this specific purpose. This new allocation will significantly increase the total area of business land in the village to provide local jobs, which will help reduce the high levels of out-commuting.

<u>Policy 8: Land formerly known as the Toat Café, Stane Street, Pulborough</u> (PPNP27)

Support is given to the redevelopment of Land formerly known as the Toat Café as shown on the Policies Map for the following uses to include commercial, leisure parkland and some enabling housing development. Support is given to any proposal subject to the following criteria being met:

- i. Safe Access is provided off the A29;
- ii. Any proposal should demonstrate it is appropriate to the local context. Particular regard should be given to design, height, massing and use of materials appropriate to the local context;
- iii. All external lighting shall be designed and laid out to minimise light pollution and support the dark skies policy of the South Downs National Park:
- iv. Where appropriate existing field boundaries will be retained and enhanced with native species to ensure an appropriate and effective soft scape/green transition from proposed development to the wider open countryside and help to minimise the visual impact of the proposal;
- v. Any planning application should address the issues of poor surface water drainage in the area;

- vi. Any development should be sympathetic to existing listed buildings adjacent to the site;
- vii. Schemes proposed for a site shall identify and retain those features on site that are particularly important for bats and any impacts likely to cause disturbance to important routes used by bats for foraging or commuting; and show how and where any external lighting will be installed (through the provision of appropriate lighting contour plans, Isolux drawings and technical specifications) so that it can be clearly demonstrated that areas to be lit will not disturb or prevent bats using their territory;
- viii. All external lighting shall be installed in accordance with the specifications and locations set out in the scheme and maintained thereafter in accordance with the scheme. Under no circumstances should any other external lighting be installed without prior consent from the local planning authority.

4.23 This policy encourages the redevelopment of land as set out in the Policies Map and currently partially occupied by the Toat Café, which does not present an attractive gateway into the village or to the National Park to those approaching from the north. It is understood that land immediately to the west of the site on the Policies map is under the same ownership. A proposal to enable the development of the above commercial or leisure activities by building two or three large houses fronting on to and accessed from Blackgate Lane on this adjacent land would be supported. Such houses should be designed according to the principles laid out elsewhere in this Plan.

Policy 9: Pulborough Garden Centre, Stopham Road (PPNP16)

Proposals for development to intensify or to extend the existing garden centre and the facilities of its ancillary uses at Pulborough Garden Centre within the land shown on the Policies Map will be supported provided any proposed extension or addition:

- i. Has regard to conserving the special landscape and scenic beauty of the South Downs National Park;
- ii. Considers re-designing the entrance to accommodate any increase in traffic:
- iii. Reviews hours of operation due to the rural nature of the site and its locality;
- iv. Is designed in such a way that the massing and height of any proposal is appropriate to the area;
- v. Any development should be sympathetic to existing listed buildings adjacent to the site;
- vi. Schemes proposed for a site shall identify and retain those features on site that are particularly important for bats and any impacts likely to cause disturbance to important routes used by bats for foraging or commuting; and show how and where any external lighting will be installed (through the provision of appropriate lighting contour plans, Isolux drawings and technical specifications) so that it can be clearly demonstrated that areas to be lit will not disturb or prevent bats using their territory;
- vii. All external lighting shall be installed in accordance with the specifications and locations set out in the scheme and maintained

thereafter in accordance with the scheme. Under no circumstances should any other external lighting be installed without prior consent from the local planning authority.

4.25 This policy enables the appropriate expansion of the popular garden centre to the west of the village to create more jobs but only within defined area to minimise impact on the National Park. The policy requires that the design of these proposals must show how the layout of new buildings will not harm the character of the Park.

4.26 This policy also protects the South Downs Light Railway which is a highly valued visitor attraction within the Centre.

Policy 10: Multi-Purpose Community & Sports Centre, Pulborough

Proposals to improve and extend the existing sports pavilion on Rectory Close, as shown on the Policies Map, including the provision of new community (D2) use buildings, will be supported. Proposals should be delivered in accordance with the following principles:

- i. Schemes proposed for a site shall identify and retain those features on site that are particularly important for bats and any impacts likely to cause disturbance to important routes used by bats for foraging or commuting; and show how and where any external lighting will be installed (through the provision of appropriate lighting contour plans, Isolux drawings and technical specifications) so that it can be clearly demonstrated that areas to be lit will not disturb or prevent bats using their territory;
- ii. All external lighting shall be installed in accordance with the specifications and locations set out in the scheme and maintained thereafter in accordance with the scheme. Under no circumstances should any other external lighting be installed without prior consent from the local planning authority.

4.27 This policy enables the expansion of existing facilities on Rectory Close to meet growing demand from the larger village population. The Parish Council has developed plans for this expansion and will utilise funds already collected from past development projects. Given the close proximity of the New Place Farm site allocated in Policy 2 of the PPNP, it is appropriate that that scheme also makes a financial contribution to the implementation of this policy. Current plans to improve and extend do not involve developing outside of the existing footprint.

Policy 11: West Glebe, Pulborough (PPNP01)

Proposals to extend the graveyard into, and to lay out a new public footpath across, land at West Glebe, as shown on the Policies Map, will be supported, provided they do not harm the openness of the Local Green Space and meet the principles below:-

iii. Schemes proposed for a site shall identify and retain those features on site that are particularly important for bats and any impacts likely to cause disturbance to important routes used by bats for foraging or commuting; and show how and where any external lighting will be

- installed (through the provision of appropriate lighting contour plans, Isolux drawings and technical specifications) so that it can be clearly demonstrated that areas to be lit will not disturb or prevent bats using their territory;
- iv. All external lighting shall be installed in accordance with the specifications and locations set out in the scheme and maintained thereafter in accordance with the scheme. Under no circumstances should any other external lighting be installed without prior consent from the local planning authority.

4.28 This policy allows for some public benefits on a proposed Local Green Space that do not compromise its open character or location within the Conservation Area. There is a need for additional graveyard space and the adjoining path that runs along the edge of the space is becoming increasingly popular with people walking between the railway station and the new residential areas to the north. This policy is designed to make the area more attractive and in keeping with a village setting and the conservation area.

Policy 12: Tourism Development

Proposals for the development of new tourism facilities will be supported provided they have regard to conserving the special landscape and scenic beauty of the National Park.

4.29 This policy encourages new proposals to come forward around the station to encourage more tourism trips from the station to the village and South Downs National Park. To support this proposal, an interactive WildArt trail has been established which encompasses a 4 kilometre walk between Pulborough station and the RSPB nature reserve within the South Downs National Park.

4.30 The new Digital Tourist Information Boards will be supported as they will provide useful and varied information for those visiting Pulborough for the first time.

Policy 13: Community Facilities

Proposals to improve the viability of an established community use of the following buildings and facilities by way of the extension or partial redevelopment of existing buildings will be supported, provided the design of the scheme and the resulting increase in use are appropriate in design terms and will not harm the amenities of adjoining residential properties. The following principles should be met:

- v. Schemes proposed for a site shall identify and retain those features on site that are particularly important for bats and any impacts likely to cause disturbance to important routes used by bats for foraging or commuting; and show how and where any external lighting will be installed (through the provision of appropriate lighting contour plans, Isolux drawings and technical specifications) so that it can be clearly demonstrated that areas to be lit will not disturb or prevent bats using their territory;
- vi. All external lighting shall be installed in accordance with the specifications and locations set out in the scheme and maintained

thereafter in accordance with the scheme. Under no circumstances should any other external lighting be installed without prior consent from the local planning authority.

- 1. Village Hall
- 2. Allotments sites
- 3. St Mary's Primary School
- 4. Youth Club
- 5. Sports Pavilion, Rectory Close
- 6. Bowling Club, Rectory Close
- 7. Library/Community hub
- 8. St Mary's Church
- 9. United Reformed Church
- 10. Roman Catholic Church and accompanying car park
- 4.31 This policy serves two purposes; it firstly sets out which community facilities should be protected from unnecessary loss and secondly it makes provision for their improvement to support their ongoing viability.
- 4.32 The facilities selected are all highly valued by the local community and collectively deliver a wide range of community benefits. Unless those benefits are no longer required by the community then the policy requires they are protected. Should a development scheme require the loss of a facility that cannot be justified in that way and very clear evidence should be given then a replacement facility of at least equal benefit must be provided so that it can be occupied prior to the loss of the existing facility. It must also be provided in such a way that it is convenient to the local community. In due course, the Parish Council will make applications to the District Council for the designation of some or all of these facilities as Assets of Community Value under a separate provision of the Localism Act.
- 4.33 The policy also encourages the improvement of community facilities to enable them to remain viable. This may require new development to extend the existing facility and this will be supported in principle, provided any issues with additional car parking or with local amenities can be satisfactorily resolved.
- 4.34 It is known that the Wey and Arun Canal Trust intend to repair and open the old canal which used to run in the north west of the parish before joining the river Arun at Pallingham. Proposals for developments that would prevent such action in the future would not be supported.

Policy 14: Local Green Spaces

The Neighbourhood Plan designates Local Green Spaces in the following locations, as shown on the Policies Map:

- 1. Main Recreation Ground including Bowling Club
- 2. Cousins Way Recreation Ground including Allotment Site
- 3. Rivermead Nature Reserve
- 4. East Glebe Field
- 5. West Glebe Field
- 6. Marehill Common
- 7. Nutbourne Common Recreation Ground

Proposals for development in a Local Green Space will be resisted, unless they are ancillary to the use of the land for a public recreational purpose or are required for a statutory utility infrastructure purpose.

4.35 This policy designates those open spaces within and adjoining the built-up area as Local Green Spaces to give them the equivalent protection to the Green Belt in order to prevent harmful development.

4.36 The evidence base includes a study which describes each space in detail and sets out how they can be justified in accordance with the criteria established by the National Planning Policy Guidance (paras 76-77). There are many other open spaces in the parish that have an amenity or visual benefit for the local community. These spaces do not qualify as Local Green Spaces but are already offered protection by other development plan policies.

Policy 15: Design

Since work started on the Neighbourhood Plan in 2013 – and since both the Pulborough and Nutbourne Design Statements were published – there is a wide realisation that climate change is now inevitable. The Neighbourhood Plan Steering Group is concerned that there needs to be greater emphasis that all construction, including extensions and renovations, are planned with the needs of living in warmer and wetter conditions. Rising sea levels might be expected to affect the tidal flows and winter flood levels of the River Arun.

The Neighbourhood Plan Steering Group would like to draw attention to the recent work of the scientists of BRE Group (previously Building Research Establishment) in developing the BREEAM range of sustainability standards and especially the Home Quality Mark (HQM). HQM is a national standard for new homes, which uses a simple 5-star rating to provide impartial information to home-owners and buyers from independent experts on a new home's design, construction quality and running costs.

The scale, density, massing, height, landscape design, layout and materials of all development proposals, including alterations to existing buildings, will be required to reflect the architectural and historic character and scale of the surrounding buildings and landscape, as detailed in the Pulborough Design Statement and Nutbourne Design Statement. In particular, the effects of any proposed development should respect any conservation area within the parish.

Particular regard should be had to the design principles which start on page 43 of the Pulborough Design Statement.

4.37 This policy requires the design of development proposals to acknowledge and respond to the existing characteristics of the parish. Both Pulborough and Nutbourne have adopted village design statements (in the evidence base), to which all proposals in those areas should refer. In addition, the policy has drawn from those statements some design principles of special importance to determining the quality of a design proposal. Applicants should pay special attention to those principles when preparing their applications and design statements.

4.38 Since the Design Statement was published in 2013 technology and standards have moved on, so the Neighbourhood Plan Steering Group would like to add to the principles laid down in the Design Statement that designers of all new developments should adopt 'Secured by Design' which is becoming an industry standard focusing on crime prevention and the use of security standards for a wide range of applications and products.

5: COMMUNITY AIMS

The purpose of this section is to place on record projects that the Neighbourhood Plan Steering Group (NPSG) consider as beneficial for the future of the village. They are aspirational rather than prescriptive and future developers might take them into consideration for their proposals.

- 1. The village requires the support of numerous trades to enable it to function. These include care workers, shop assistants, teaching assistants, nursing assistants, gardeners, handymen, and many more. Little rented accommodation affordable to those on lower wages has been built in Pulborough for 20 or more years which is why the NPSG supports the Community Land Trust. The NPSG would support proposals for the construction of properly affordable rented accommodation which, at 2019 prices, should be affordable to a single person earning around £20,000 or a couple jointly earning around £30,000 a year.
- 2. The main sewage system in the village was originally installed in the 1930's and since the turn of the Millennium evidence is available that records that it is failing when under stress. The NPSG would support efforts to improve the overall sewage and drainage system within the parish. See the paper Sewerage and Drainage Report 2019 listed under Evidence Base Documents.
- 3. All residents of Codmore Hill have to travel down the A29 and across Pigeon Gate Bridge to get to the school, the medical centre, the library, the village hall and all churches. The A29 is increasingly busy which has been recognised as it has been redesignated by the Department for Transport as part of the Major Road Network. The narrow pedestrian footpath across Pidgeon Gate Bridge places people in very close proximity to heavy traffic and transport. Before any development is considered in Codmore Hill, either in this plan or any future plan, the NPSG proposes two projects:
 - i. There is a long-standing plan to put a separate footbridge across the railway on the southern side of the bridge. There are some funds already allocated for this. Network Rail have said they would have no objections provided it did not block maintenance access to Pigeon Gate Bridge.
 - ii. There is a footpath, No. 2330, which runs from the A29 near Sainsburys, beside the Riverside estate to the railway where it cross the tracks at ground level. It then climbs a steep hill using steps, goes through New Place Nurseries, directly adjacent to the village school playing fields and on down to Lower Street. The NPSG believe that it is to the benefit of residents to separate them from the traffic of the A29 by upgrading this path so it can be used by pushchairs and disabled people and putting a bridge across the railway to separate pedestrians and trains. There are currently no plans or funds for this project.
- 4. Maps of Codmore Hill clearly show that there are fields between the Riverview estate and Cray Lane bordered by the railway to the east and the houses along the A29. It is understood that these fields have various

owners. The NPSG considers it is likely that this land will go for housing in future Neighbourhood Plans later this century.

In this current plan the NPSG is supporting proposals to extend the Broomers Hill Industrial Estate. The NPSG would like to suggest that consideration is given to the construction of a cycleway to run between Clay Lane and footpath 2330 (see 3ii above) directly beside the fence bordering the railway. The intention is to remove pedestrians and cyclists from having to walk/cycle beside the A29. There are no funds for this and no approaches have been made to landowners.

- 5. The current Youth Club building beside St Mary's School is leased from West Sussex County Council and that lease ends in 2020. The NPSG strongly believes that a modern purpose-designed youth club can be provided as part of a future development in the village. There are currently no funds and no plans for this.
- 6. The Plan puts forward the proposal of 170 houses on the New Place Nurseries site PPNP09/10. The main vehicle access to this site proposed by the developer and approved in principle by West Sussex Highways is through Glebelands.

At present, the only vehicle access to the nursery site is from the A29, via the lane between the slope down from Pigeon Gate Bridge and beside the New Place Road junction. This present access is proposed by the developers as a pedestrian access only or for the use of emergency vehicles.

The A29 has been recently redesignated to be part of the Major Road Network and as such there is likely to be additional funding in the future to support this regrade. Should this regrading opportunity arise, this whole area would benefit from the provision of improved connectivity to the New Place Nursery site.

There are other significant issues, many of which are referred to in the Plan, which could be addressed at the same time.

- Pigeon Gate Bridge itself is unsuitable for current traffic flows and elsewhere (see 5.3.1 above) we suggest a separate footbridge crossing the railway. Network Rail should consider that the time has come to replace the whole bridge.
- Currently all pedestrians coming from Codmore Hill to St Mary's School or the main recreation ground have to cross the A29 using the small refuge island just south of the New Place road junction.
- The north end of the Harwoods Garage site PPNP06 might be made available as it cannot be built on because of a protected underground water main.
- There is a small amount of 'spare' land between New Place Road and the current access to New Place Nurseries.

The costs of the redesign are likely to be beyond the finances and remit of the Parish Council who would work in partnership with other relevant bodies to explore appropriate schemes.

6. IMPLEMENTATION

6.1 The Neighbourhood Plan will be implemented through a combination of the local planning authority's consideration and determination of planning applications for development in the parishes and through steering public and private investment into a series of infrastructure proposals contained in the plan.

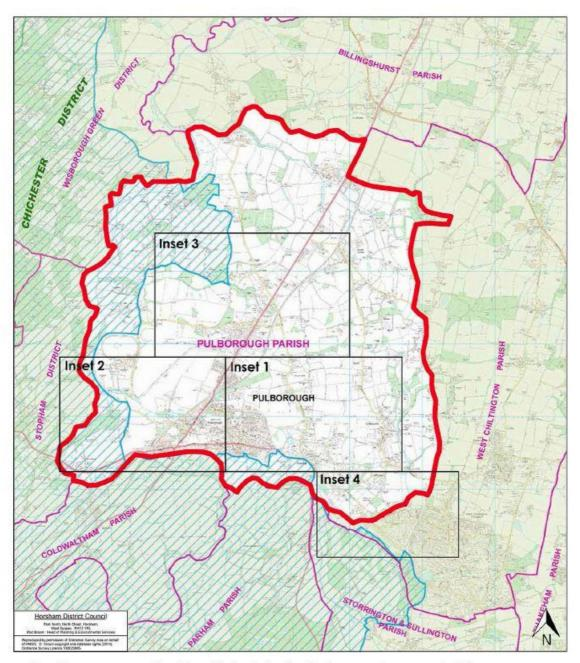
Development Management

- 6.2 Most of the policies contained in the Plan will be delivered by landowners and developers. In preparing the Plan, care has been taken to ensure, as far as possible, that the policies are achievable.
- 6.3 Whilst the local planning authority will be responsible for development management, the Parish Council will also use the Plan to frame its representations on submitted planning applications. It will also work together with the District Council to monitor the progress of sites coming forward for development.

Infrastructure

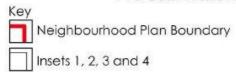
- 6.4 The Neighbourhood Plan will enable funding to be secured by HDC from planning obligations and from the Horsham Community Infrastructure Levy in order to make financial contributions to a number of infrastructure projects during the life of the plan. Policy 2 makes a specific requirement for a \$106 financial contribution towards the costs of implementing Policy 10 for example.
- 6.5 The Parish Council will wish to see sufficient infrastructure payments made by developers to fund local schools, health and utility services as a matter of course. However, it would like to express some preferences about contributions and spending in relation to other matters in the Parish, including:
 - i). Contributions to the two new footbridges across the railway line, required to keep pedestrians safe and away from traffic pollution.
 - ii). Investments in footpaths and cycle paths including Public Rights of Way to improve connectivity across the parish
 - iii). Youth Club and Sports Pavilion facilities
- 6.6 The prioritisation and timing of these projects will be based on an assessment by the Parish Council of community need, viability and affordability and longterm community benefit and urgency.

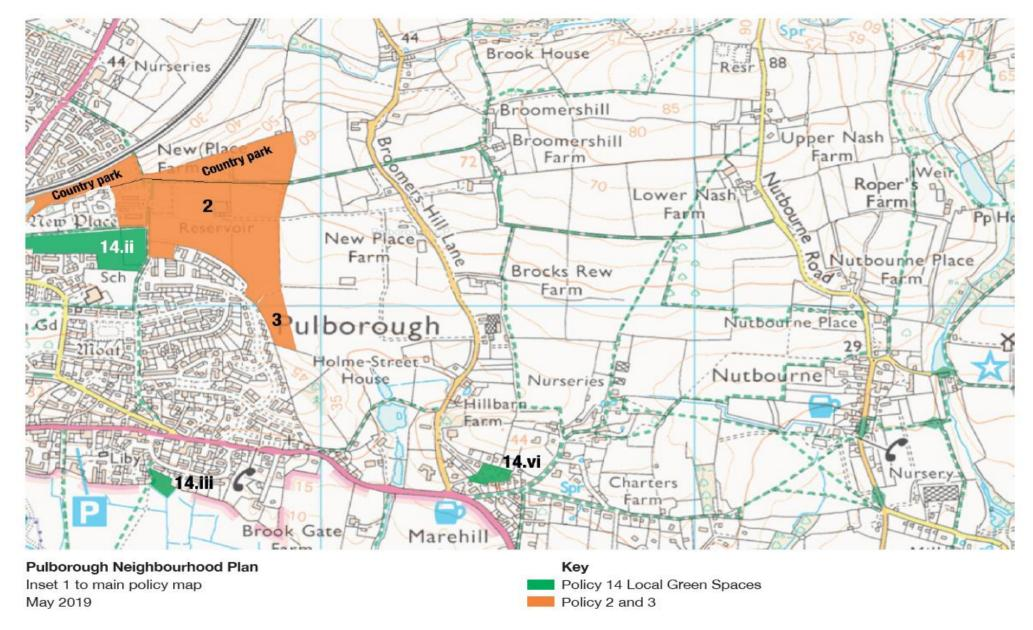
POLICIES MAPS

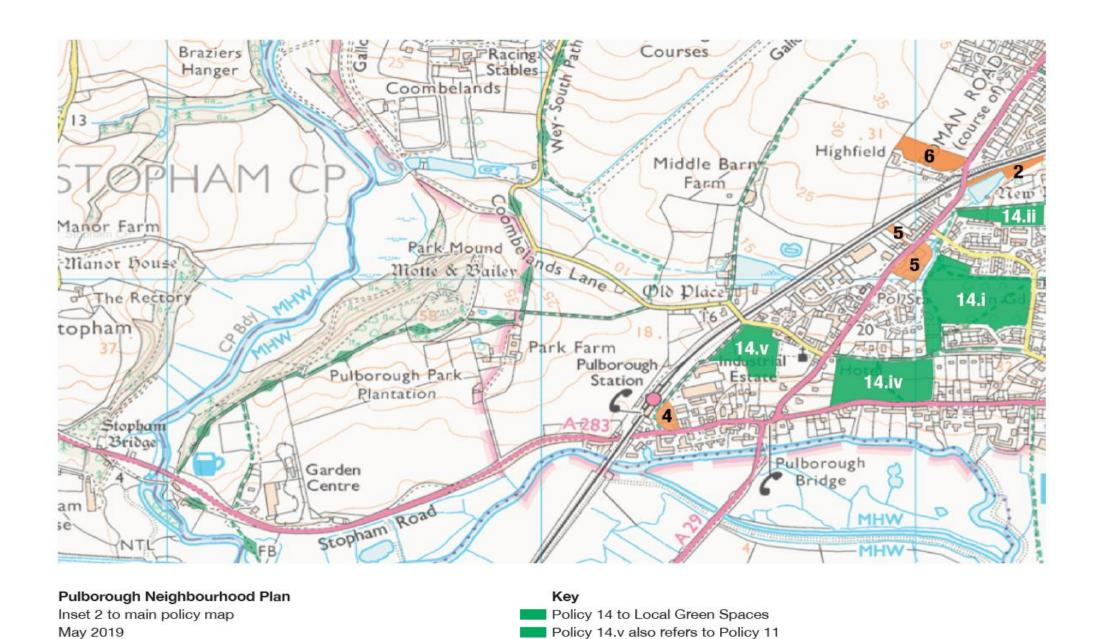


Pulborough Parish Neighbourhood Plan:

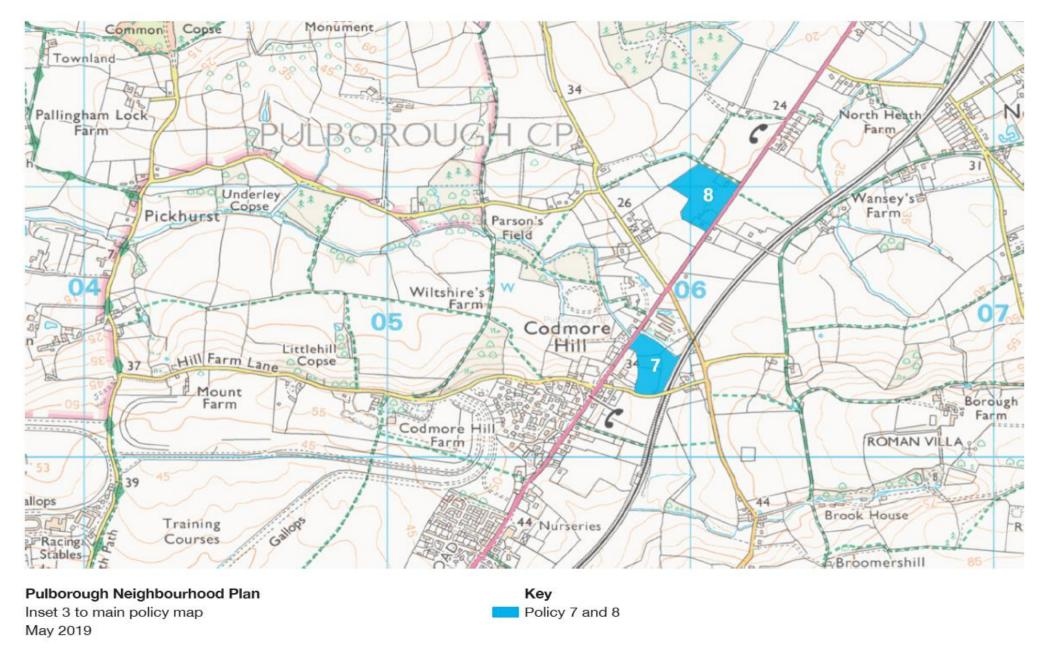
Pre Submission Version, June 2015

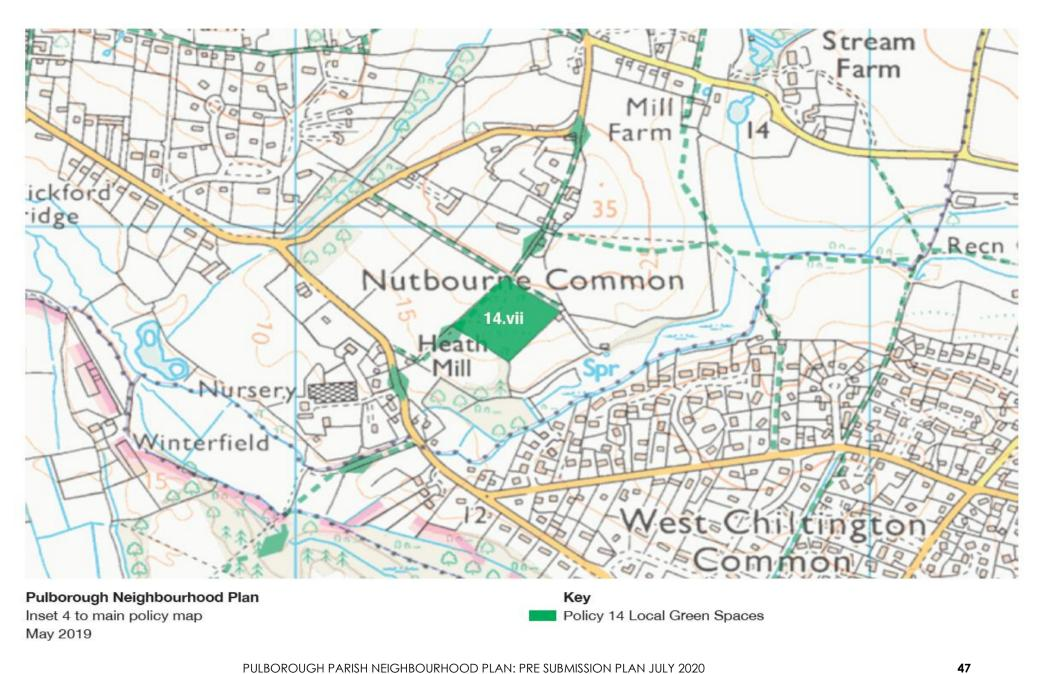






Policies 2, 4, 5 and 6





EVIDENCE BASE DOCUMENTS

- National Planning Policy Framework (NPPF) Available at www.gov.uk/government
- Horsham District Planning Framework (HDPF) Available at www.horsham.gov.uk

The following are available for download from the Parish Council website www.pulboroughparishcouncil.gov.uk/neighbourhoodplan.php

- Pulborough Transport Plan 2010
- Pulborough Community Action Plan 2012 to 2015
- Pulborough Design Statement
- Pulborough Data Set
- Pulborough Housing Needs Survey 2011
- Nutbourne Village Design Statement 2006
- Brinsbury Centre of Rural Excellence Supplementary Planning Document
- Pulborough Neighbourhood Plan Stage 1 Report (Parts A & B)
- Pulborough Neighbourhood Plan Draft Sustainability Appraisal 2015
- Pulborough Neighbourhood Plan Site Assessments Report
- Household Survey Results
- AECOM Housing Needs Assessment 2017
- Sewerage and Drainage Report 2019
- Sussex Biodiversity Record Centre Report 31/08/04
- Strategic Environmental Assessment (SEA) / Sustainability Appraisal / Environmental Report
- Habitats Regulations Assessment (HRA) including Appropriate Assessment (AA)
- SEA Non-technical Summary